







25 – 29 MAY 2015 LISBON CONGRESS CENTRE, PORTUGAL

## Open geospatial data and technologies for eliciting Slow and Smart Tourism: the Via Regina case

Maria Antonia Brovelli, Marco Minghini, Giorgio Zamboni

Politecnico di Milano (DICA) – Laboratorio di Geomatica, Polo Territoriale di Como









## Via Regina

POLITECNICO

**MILANO 1863** 



Via Regina defines a cross-border area between Italy and Switzerland

SVIZZERA

trade and cultural route since Roman times

LECCO

transalpine system of soft mobility links



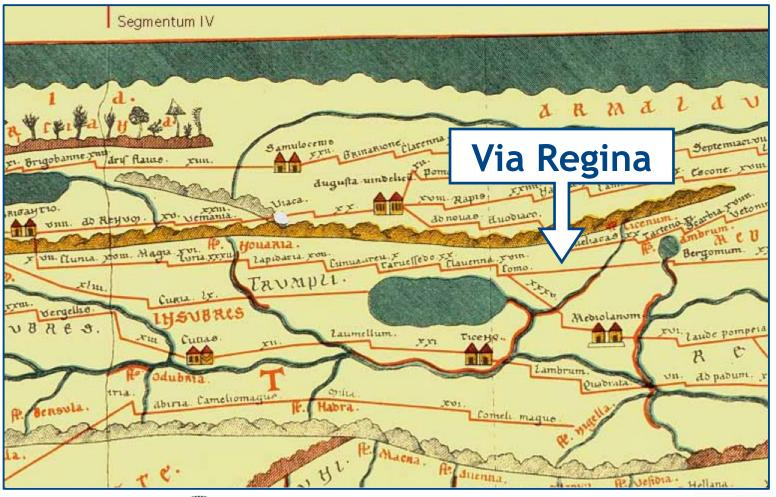




## Via Regina



Via Regina defines a cross-border area between Italy and Switzerland







POLITECNICO

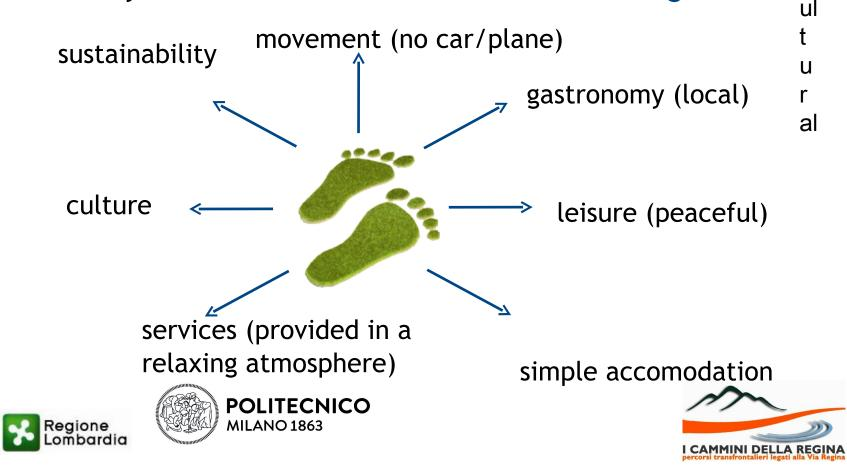




## Slow tourism at a glance

### A special case of sustainable tourism focused on:

- environmental friendliness
- rediscovery of local traditions and cultural knowledge



С





Allows everyone to report interesting elements using an Android device

- historical and cultural elements
- morphological elements
- tourist elements
- critical elements
- warnings





POLITECNICO





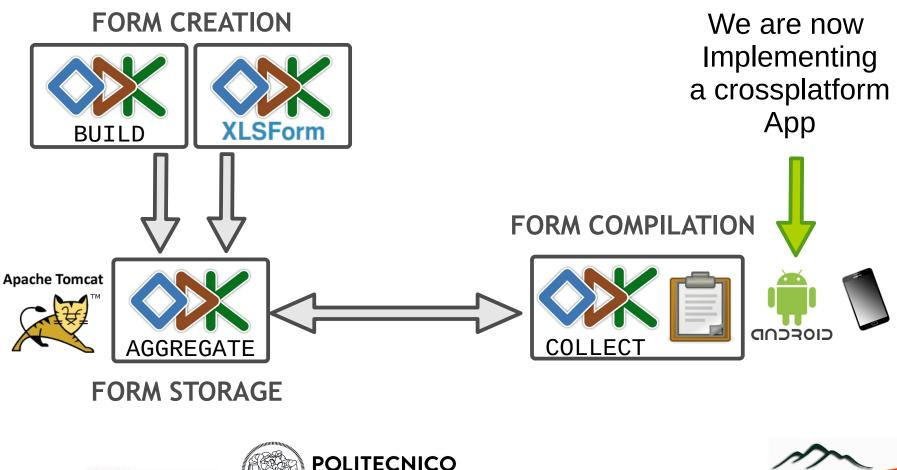


I CAMMINI DELLA REGINA

Based on the suite of tools



management of mobile data collection through a set of related applications

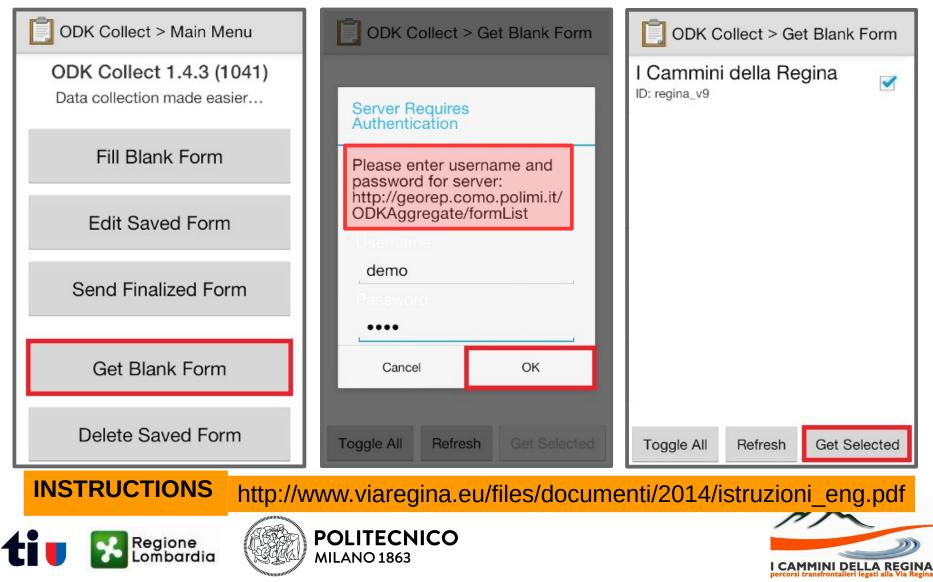








#### Form download







### Form compilation

ODK Collect > Main Menu ODK Collect 1.4.3 (1041) Data collection made easier... **Fill Blank Form** Edit Saved Form Send Finalized Form Get Blank Form

**Delete Saved Form** 



Finished scanning. All forms loaded.

Architectural Barriers Added on Fri, Mar 07, 2014 at 10:25

Arredo\_urbano Added on Wed, Mar 05, 2014 at 13:14

I Cammini della Regina Added on Sun, Apr 06, 2014 at 16:13

Point Of Interest Added on mer, gen 22, 2014 at 16:29

sample Added on Thu, Apr 03, 2014 at 15:33

POLITECNICO



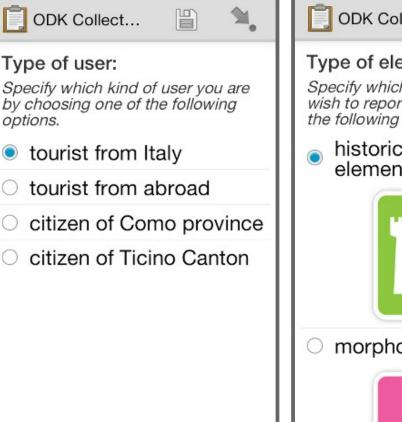


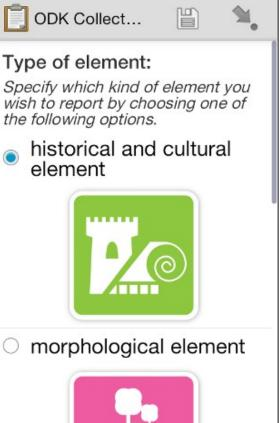






#### Form compilation

















### Historical and cultural elements

- > Museum
- × ethnographic
- × thematic
- × gallery
- × collections
- Religious building
- × church
- × oratory
- × sanctuary
- × chapel
- × via crucis
- × fresco
- × abbey

### Civil building <a>[]</a>

- x historical building
- x contemporary building
- x traditional building
- × monument
- Rural building <a href="https://www.initegieta.com">initegieta.com</a>
- × pasture/shed
- x snow deposit
- x graa/metato (chestnuts drier building)
- x roccolo (system designed to catch birds)
- casello/turbino (buildings for the storage of perishable foods)
- x hydraulic structures
- × masseria (farm)





POLITECNICO MILANO 1863







### Historical and cultural elements

- > Archaeological element
- x archaeological element
- x archaeological site
- × element inside a building
- × single element
- > Military building
- × castle
- × tower
- × defensive wall
- × fort
- × trench
- x redoubt (secondary fort)
- × bunker





- Factory <a>[6]</a>
- × furnace
- x trip hammer
- × mill
- × sawmill
- × quarry
- × mine
- × rural factory









### \* Morphological elements 🗔

- Surface Image Surface
- × pavement
- x natural material
- × gravel
- × asphalt
- × steps
- × ford

### Bounding escarpment

- × rock
- x ground escarpments
- x rock escarpments
- x support walls
- x boundary walls and railings
- x tree-lined aven





POLITECNICO

- × fence/barrier
- × vertical plate
- Traffic support and manufactured products
- × kilometric stone
- × border stone
- × stone marker
- × isolated tree
- × inscription
- × fountain
- × ancient laundry

- × bridge
- × rest of bridge
- × tomb
- × underpass
- × tunnel
- × panoramic viewpoint







### 💠 Tourist elements 🚺

- Accommodation
- × hotel
- × hostel
- × B&B
- × hut/shelter
- × camping
- x private accommodation
- x free accommodation
- × agritourism
- × apartment
- > Transport 📃
- × bus stop
- × dock/ferry
- x train station
- funicular and ski lift



#### Services

- × pharmacy
- × parking
- × school
- x public safety
- × spring
- × city hall
- × post office
- × wc
- × bank

### >Products 🔁

- × wine shop
- × craft
- x food/typical products

POLITECNICO clothing shop

- × park area
- × ATM
- × info point
- × wifi hotspot
- x bike sharing
- × electric car charging point
- x hospitals/emergency room
- × hiking signs







### Food Service

- × restaurant
- x crotto (cellar inside a natural curve)
- × bar
- x food shop

### Critical elements []

- > Morphological 📉
- × ford
- × landslide
- > Structural <u>[]</u>
- x crossing with traffic light
- x crossing without crossing stripes
- x crossing with crossing stripes



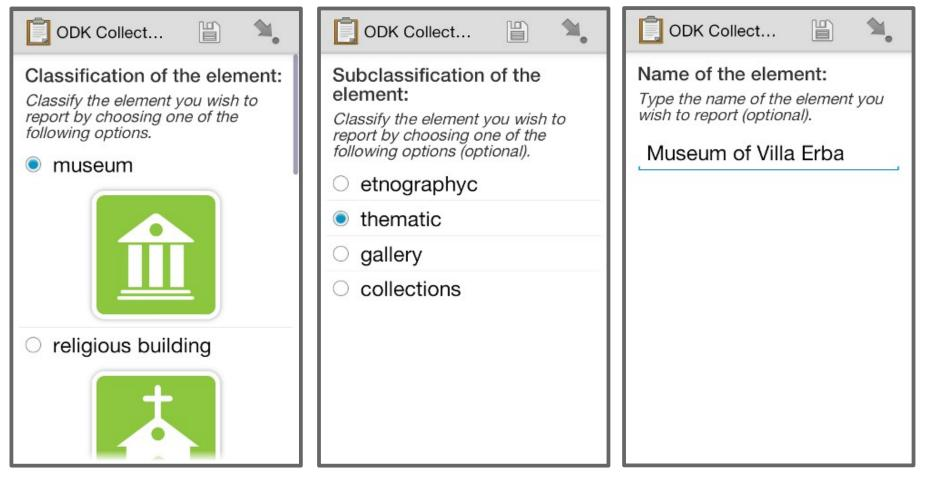
- ✤ Warning 
  ▲
  - [whatever kind of warning the user specifies]







### Form compilation







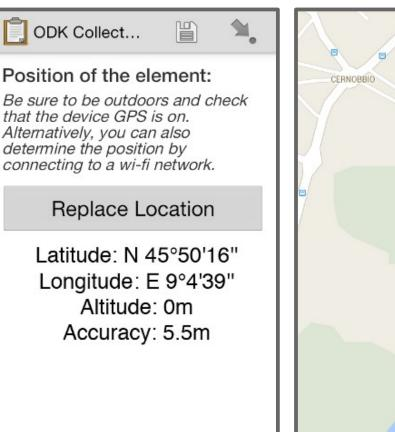
POLITECNICO

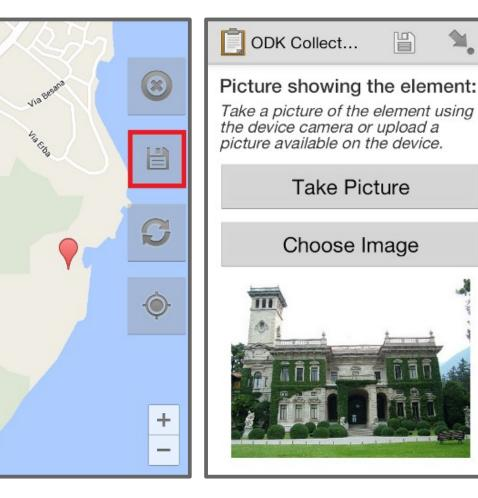






#### Form compilation









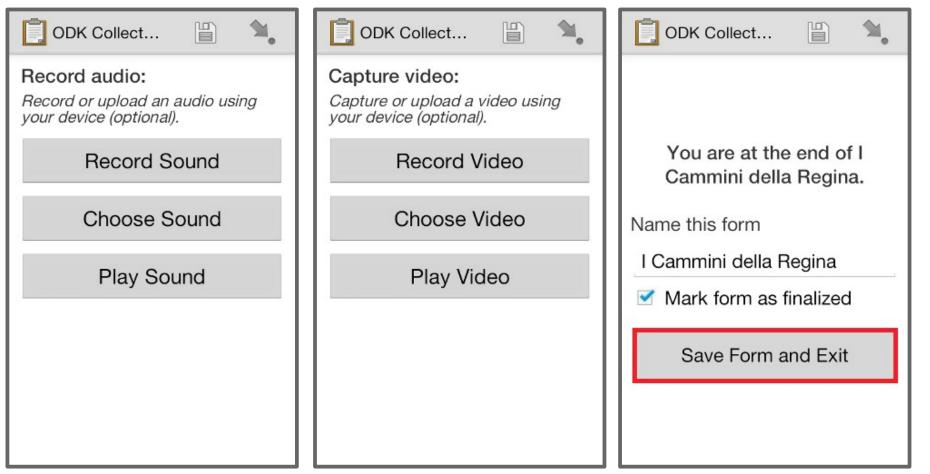
POLITECNICO







#### Form compilation







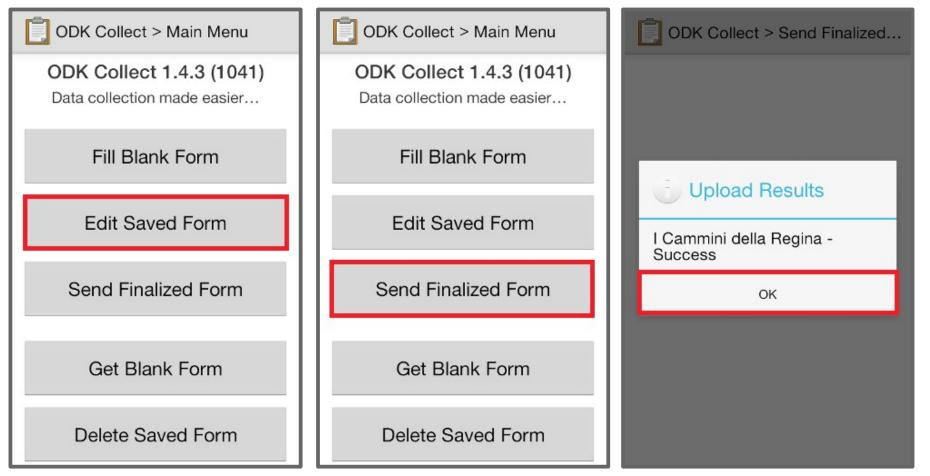
POLITECNICO







### Form compilation













## Mapping parties



SABATO 3 MAGGIO 2014

MapPart



PIAZZOL











### **Mapping parties**



### Cernobbio-Piazzola – May 3, 2014



#### http://viaregina.como.polimi.it/mapparty



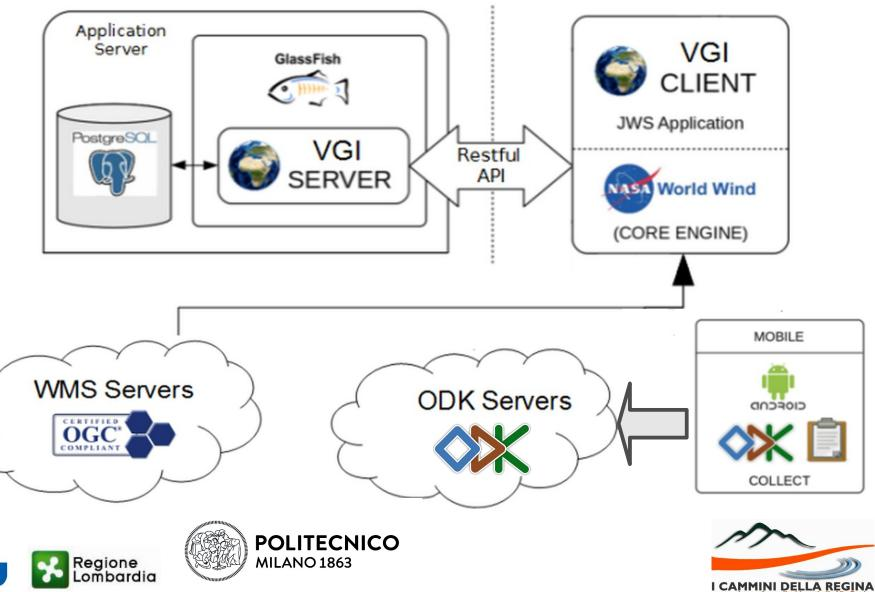






### A 3D social platform: architecture



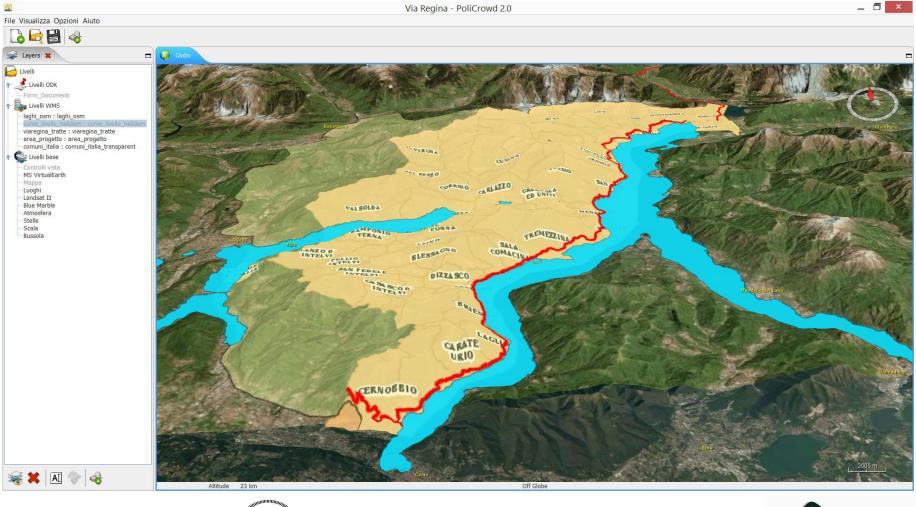




### **3D** viewer



### Connection to WMSs (among them those of the project)









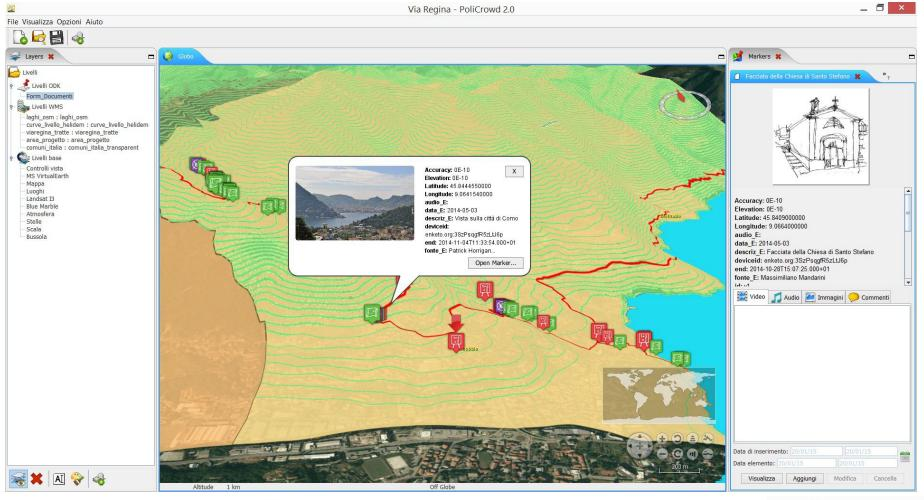






#### Connection to ODK servers (among them those of the project)

POLITECNICO





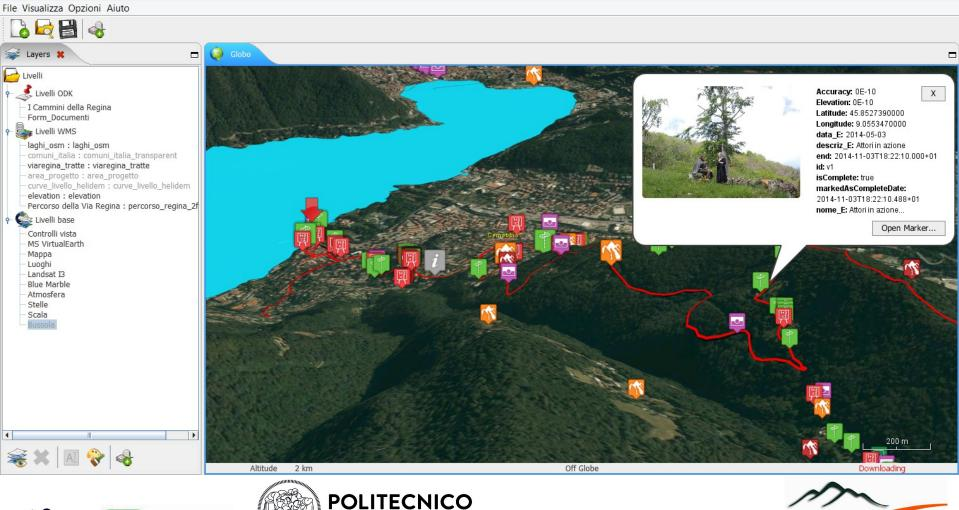




### **3D** viewer



### Query of the ODK data & point enrichment with multimedia contents



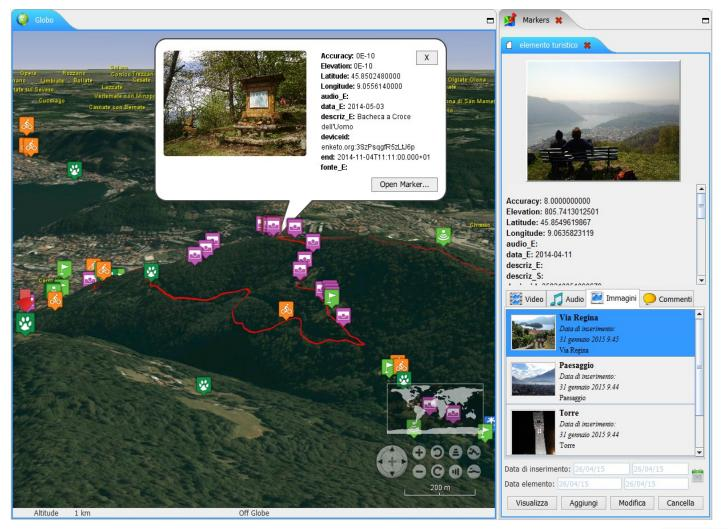


















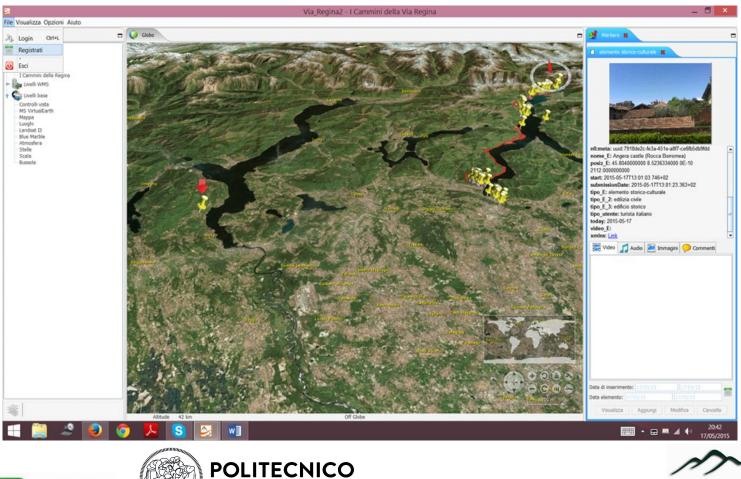




### Accessing it with Java 🛛 🔛 📕 🖵 **Webstart**



### http://viaregina2.como.polimi.it/ViaRegina20/











## Acknowledgments



This research has been funded by the INTERREG "I Cammini della Regina – Percorsi transfrontalieri legati alla Via Regina (The paths of Regina – Crossborder paths departing from Via Regina)" 2007-2013 project.

http://www.viaregina.eu

https://www.facebook.com/viaregina2.0

https://twitter.com/viaregina20

# Thanks for your attention!

Maria Antonia Brovelli

Politecnico di Milano Laboratorio di Geomatica – Polo Territoriale di Como Via Valleggio 11, 22100 Como (Italy)

maria.brovelli@polimi.it

POLITECNICO





